RESOLUTION NO. 2020-069

A RESOLUTION OF THE CITY COUNCIL OF THE CITY OF ELK GROVE APPROVING THE FINAL MAP FOR BRUCEVILLE MEADOWS VILLAGE 5 (SUBDIVISION NO. 15-029-05) AND AUTHORIZING THE CITY MANAGER TO EXECUTE THE SUBDIVISION IMPROVEMENT AGREEMENT (CEQA EXEMPT)

WHEREAS, on July 26, 2017, the City Council of the City of Elk Grove (City) approved a Community Plan Amendment, Large Lot Tentative Subdivision Map, Small Lot Tentative Subdivision Map, Design Review for Subdivision layout and abandonment of right-of-way and easements for Bruceville Meadows Subdivision project (EG-15-029); and

WHEREAS, the City has approved the Bruceville Meadows Large Lot Final Map (Subdivision No. 15-029); and

WHEREAS, staff has reviewed the Final Map and finds it technically correct and that all applicable Final Map conditions of approval have been satisfied; and

WHEREAS, a Subdivision Improvement Agreement for the Final Map has been approved by the City Attorney and bonds have been posted to the City for the construction of the required improvements; and

WHEREAS, the Final Map is statutorily exempt from the California Environmental Quality Act (CEQA) Statutory Exemptions, Title 14 of the California Code of Regulations Section 15268(b)(3) Ministerial Projects, approval of final subdivision maps, and a Notice of Exemption will be filed with the Sacramento County after the filing of this map.

NOW, THEREFORE, BE IT RESOLVED by the City Council of the City of Elk Grove that:

- The location and configuration of the lots to be created by the Final Map for Bruceville Meadows Village 5 (Subdivision No. 15-029-05) substantially comply with the previously approved Small Lot Tentative Subdivision Map and Large Lot Final Map; and
- 2) The Final Map is determined to be statutorily exempt from the California Environmental Quality Act (CEQA), Statutory Exemptions, Title 14 of the California Code of Regulations Section 15268(b)(3) Ministerial projects, approval of final subdivision maps; and
- 3) The City Council of the City of Elk Grove, pursuant to Government Code Section 66458, hereby approves the Final Map for Bruceville Meadows Village 5 (Subdivision No. 15-029-05), a copy of which is attached as Exhibit A and made a part of this Resolution; and

4) The City Council of the City of Elk Grove hereby authorizes the City Manager to execute the Subdivision Improvement Agreement for the Final Map and directs the City Clerk to transmit the Final Map to the County Recorder of the County of Sacramento for filing.

PASSED AND ADOPTED by the City Council of the City of Elk Grove this 25^{th} day of March 2020

STEVE LY, MAYOR of the

ATTEST:

JASON LINDGREN, CITY CLERK

APPROVED AS TO FORM:

JONATHAN P. HOBBS,

EITY ATTORNEY

EXHIBIT A

OWNER'S STATEMENT

UNDERSIGNED HEREBY CONSENT TO THE PREPARATION AND FILING OF FINAL MAP SUBDIVISION NO. 15-029-05. BRUCEVILE MEDOMS AGE 5 — AND OFFERS FOR DEDICATION AND DOES HEREBY DEDICATION. THE UNDERSIGNED
THIS FINAL MAP
VILLAGE 5 - ANI
THE FOLLOWING:

REAL PROPERTY DESCRIBED BELOW IS GRANTED IN FEE SIMPLE TO OF ELK GROVE:

LOT P AND LOT S

THE REAL PROPERTY DESCRIBED BELOW ARE DEDICATED AS EASEMENTS:

TO THE CITY OF ELK GROVE FOR PUBLIC USES, ALLAN DETRICK ANTIVUE.
MALEDO COURT, MONSERRATE STREET AND MONTRAM WAY MITHIN THE BONNDARES OF THE MAP SHOWN HEREON FOR PUBLIC STREET PURPOSES, SUBJECT TO MIPROVAREN.

AN EASEMENT FOR PUBLIC UTILITY FOR PLANTING AND MAINTAINING TREES, INSTALLIZIONA MO MAINTENANCE OF ELECTROLLERS, TRAFFIC CONTROL DEDUCES, WATER AND CAS PIPES, AND FOR OVERHELD AND UNDERGROUND WIRES. AND CONDUITS FOR ELECTROCAL, ELECTROCAL, AND TELEPHONE AND TELEPHONE AND TELEPHONE AND TELEPHONE WITH ALL APPURITEMANCES PERTANNING THERETO, ON CONTROLLORS, TOTAL MACHOS THERE OF LAND ADJACENT TO AND DESIGNANTED AS THORM, THE PUBLIC STREETS AS SHOWN HEREON AND DESIGNANTED AS THORM, HEREON AND DESIGNANTED AS THORM THE OWN THE

RIGHT OF WAY AND EASEMENTS ON BEHALF OF THE PUBLIC FOR THE USE OF A PEDESTRAIN WALKHAY ON, OVER, AND ACROSS THOSE STRIPS OF LAND SHOWN HERON AND DESIGNATED PEDESTRAIN EASEMENT (PE).

TO THE CITY OF ELK GROVE AN EASEMENT FRE TREES THREE THEM STANKS, HEDGES, STRUCTURES, INTURAL GROWN, FENCES OR OTHER OBSTRUCTIONS TO THE VIEW HIGHER THAN TWO FEET SIX INCHES OR AGROST HAY EARL OFFER AND STANKS THAN THE STANKS TO ARROW TO SHARK THAN THE STANKS THAN THE STANKS TO STANK THAN THE STANKS TO STANK THAN THE STANKS TO STANK THAN DESIGNARED HERRON AS "VISIBILITY EASEMENT" (VE).

THE FOLLOWING IS A DEDICATION OF ACCESS RIGHTS: THE EXCLUSIVE RIGHT OF VEHICLUAR INGRESS AND/OF GERESS IS GRAVED TO THE CITY OF ELK GROVE ACROSS THE LOT LINES SHOWN HEREON AND DESIGNARED "NO INGRESS OR EGRESS RIGHT LINE".

TAYLOR MORRISON OF CALIFORNIA, LLC

A CALIFORNIA LIMITED LIABILITY COMPANY

A CALIFORNIA LIMITED LIABILITY COMPANY

BY:



NOTARY'S ACKNOWLEDGMENT

A NOTARY PUBLIC OR OFFICER COMPLETING THIS CERTIFICATE VERIFIES ONLY THE IDENTITY OF THE INDUDIDAL WHO SIGNED THE IDCUMENT TO WHICH THIS CERTIFICATE IS ATTACHED, AND NOT THE TRUTHFULNESS, ACCURACY, OR VALIDITY OF THAT DOCUMENT.

STATE OF CALIFORNIA SS COUNTY OF SECRETARY SS

A NOTARY PUBLIC, 2020. DAY OF MARCH BEFORE ME, L. Hall 54 ON THIS

A NOTIVELY APPEARED JOY PALAKY CAN (AKA)
WHO PROVED TO ME ON THE BASIS OF SATISFACTORY ENDERVICE TO BE THE
PERSON(S) WHOSE NAME(S) IS/ARE SUBSCRIBED TO THE WITHIN
NISTRAMENT AND ACKOVARLEDED TO WE THAT HES/SHC/THE SECULED THE
WITHIN HIS/HER/THEIR SIGNATURE(S) ON THE INSTRUMENT THE PERSON(S), AND THAT BY
HIS/HER/THEIR SIGNATURE(S) ON THE INSTRUMENT THE PERSON(S), OR THE
INSTRUMENT.

I CERTIFY UNDER PENALTY OF PERJURY UNDER THE LAWS OF THE STATE OF CALFORNIA THAT THE FOREGOING IS TRUE AND CORRECT.

D. Hall WITNESS MY HAND AND OFFICIAL SEAL: (HS) PRINTED NAME:

MY PRINCIPLE PLACE OF BUSINESS IS IN THE COUNTY OF: DAKEN NO.

MY COMMISSION EXPIRES: QUAUSA 5, 2022

2349485 MY COMMISSION No.:



SURVEYOR'S STATEMENT

THIS MAP REPARED BY ME OF UNDER MY DRECTION AND IS BASED UNDON A FIELD SURFEY IN CONFORMANCE WITH THE REQUIREMENTS OF THE SUBDIVISION MAP ACT AND LOCAL ORDINANCE AIT THE REQUIREMENTS OF THE SUBDIVISION MAP ACT AND LOCAL ORDINANCE AIT THE REQUIRE OWNANT IN ORDINANCE MACT AND THE THAL MAP AND THE SUBSTITUTION OF THE OWNERS TO THE CONDITIONALLY APPROVED TRAINING MAP THE MAP THAT THE MONUMENTS WILL BE OF THE CHARACTER AND WILL OSCOPY THE POSITIONS MONUMENTS WILL BE SUFFICIENT TO ENABLE THE SUBSTITUTION OF THE SUBSTITUTION OF THE SUBSTITUTION OF THE MAP AND THE MAP AND

TOTAL AREA OF THIS SUBDIVISION IS 28.456± ACRES, COMSISTING OF 110 RESIDENTIAL LOTS TOTALING 22.473± ACRES, AND 2 MISCELLANEOUS LOT TOTALING 0.234 ACRES.

S WOOD RODGERS,





CITY ENGINEER'S STATEMENT

I HEREBY STATE THAT I HAVE EXAMINED THIS FINAL MAP — SUBDIVISION NO. 3165-028-0.5. BRUCCHILLE MEDONYS VILLAGE S — AND FIND THAT IT SUBSTANTIALLY COMPLES WITH THE IENTATIVE MAP APPROVED BY THE CITY COUNCIL OF THE CITY OF ELK GROVE ON JULY 2.6. 2017 AND ANY APPROVED MAP ACTIVATION THEREOFY. THAT ALL APPLICABLE PROVISIONS OF THE SUBDIVISION MAP ACT AND LOCAL ORDINANCES HAVE BEEN COMPILED WITH.



ROBERT K. MURDOCH CITY ENGINEER, CITY OF ELK GROVE R.C.E. NO. 47644 EXPIRATION DATE: 12–31–21

SURVEYOR'S STATEMENT

DATE

B.S FIND IT TO AND FINAL 5 I HEREBY STATE THAT I HAVE EXAMINED THIS 15-029-05. BRUCEVILLE MEADOWS VILLAGE TECHNICALLY CORRECT.



WILLIAM J. STANTON L.S. NO. 7292 REGISTRATION EXPIRES: 12-31-20 DATE

CITY CLERK'S STATEMENT

1, JASON LINDGREN, CITY CLERK OF THE CITY OF ELK GROVE, HEREBY STATE THAT THE CITY COUNT. OF THE CITY OF ELK GROVE HAS APPROVED THIS FINAL MAP — SUBDIVISION NO. 15-029-05, BRUCEVILLE-MEDONS VILLAGE 5

— AND ACCEPTED, ALLAN DETRICK, ANNOE WAY, ARRADO STRET, DOS TREET, DOS TRE

JASON LINDGREN, CITY CLERK CITY OF ELK GROVE, CALIFORNIA

DATE

RECORDER'S STATEMENT

FILED THIS 2020. AT M. IN BOOK OF MAPS, AT PAGE THE REQUEST OF PLACER THILE, TO THE LAND INCLUDED IN THIS FINAL MAP BRIG VSTED AS PER CERIFICATE. NO.

DOCUMENT NO.: RECORDER OF SACRAMENTO COUNTY STATE OF CALIFORNIA

DEPUTY

BY

BRUCEVILLE MEADOWS - VILLAGE SUBDIVISION NO. 15-029-05

ALL OF LOT 5, PORTIONS OF LOTS 3 AND 4 AS SHOWN ON THE O.R.S.C. FILED IN BOOK OF MAPS, AT PAGE ORS.C.
CITY OF ELK GROVE COUNTY OF SACRAMENTO
STATE OF CALIFORNIA BRUCEVILLE MEADOWS LARGE LOT MAP,

MARCH 2020

BUILDING RELATIONSHIPS ONE PROJECT AT A TIME

3301 C 57, BLDG, 100-B TEL 916,341,7760 SADRAMENTO, CA 95816 FAX 916,341,7767

Sheet 1 of 9

2956.011

LEGEND

- SECTION CORNER FOUND AS NOTED
 - SECTION CORNER NOT FOUND
- FOUND SECTION 1/4 CORNER AS NOTED
- SECTION QUARTER CORNER NOT FOUND

#

- FOUND 1 1/4" INSIDE DIAMETER IRON PIPE PER (67 PM 19)
- FOUND 5/8" REBAR PER (67 PM 19)
- ONTO SIDEWALK SET 1" BASS DISK STAMPED "LS 6815", OFFSET AS SHOWN

0

- FOUND MONUMENT AS NOTED ON SHEET 3
- LOCATION OF 3/4" IRON PIPE WITH CAP STAMPED "LS 6815" TO BE SET
 - CENTERLINE

0

- OFFICIAL RECORDS OF SACRAMENTO COUNTY OR/O.R.S.C
- RADIAL BEARING 3
- BOOK OF MAPS

PARCEL MAPS

- PEDESTRIAN EASEMENT BW PW PUE
- PUBLIC UTILITY EASEMENT
 - OVERALL (OA)
- VISIBILITY EASEMENT M

S

- NOT TO SCALE SQUARE FEET
- CITY/COUNTY BOUNDARY SHEET INDEX LINE
- NO INGRESS OR EGRESS RIGHT LINE
- SHEET NUMBER

REFERENCES

BRUCEVILLE MEADOWS LARGE LOT BM -

BASIS OF BEARINGS

THE BASIS OF BEARINGS FOR THIS SURVEY IS THE WEST BOUNDARY LINE AS SHOWN ON SUBDIVISION NO. 15-029, BRUCEVILE, MEXDOWS LARGE LOT MAP, FILED

THE BASIS OF BEAR NORTH OF 4432 FAST.

NOTES

- ALL CURVES DIMENSIONED WITH RADIUS, DELTA, AND ARC LENGTH.
- ALL DISTANCES SHOWN HEREON ARE EXPRESSED IN FEET DECIMALS THEREOF.
- L MUTED GENERALE ENGINEERING STUDY WAS PREPARED BY WALLAGE KUHL & ASSOCIATES, FILE NO WING No. 1075201. DATED DECEMBER 21, 2015. A CORY OF THIS REPORT IS ON THE POR DELIC INSPECTION AT THE POBLIC INSPECTION AT THE PUBLIC INSPECTION AT THE PUBLIC INSPECTION. TOTAL AREA FOR THIS "BRUCE/MILE MEADOWS VILLAGE 5" SUBDIVISION IN 284-454. ACRES, CONSISTING OF 110 RESIDENTIAL LOTS AND 2 MISCLANFOUS LOT.
- 5/8" REDAR CAPPED "LS 6815" WILL BE SET AT ALL REAR LOT ORDERES, ALCHOK WITH ALL LOT LINE AMACE POWINGS OR AT A 2.00 FOOT PROLECTION ALONG LOT LINES ADJACENT TO WALLS (2.00 FOOT PROLECTION OFFERS FOR MOLE BOWINS ADJACENT TO WALLS). FROM CORNERS WILL BE SET WITH A 1" BRASS DISK STAMPED "LS SIDEWALK, OR 5/8" REBAR CAPPED "LS 6815" AT FROM LOT CORNERS THAT HAVE NO SIDEMALK.
- PHESIANT TO SECTION GEA/AGI, OF THE SUBDIVISION MAP ACT. THE FLIBMO FIRE THE PUBLIC FILMS OF THE FUBLIC RIGHT-OF-WAY DESCRIPTIONS ADDIVISION OF THE TOWN OF THE TOWN OF THE WAY FURITED "BROCKERS" WAY: FILED IN BOOK —... OF PARCEL MADONS LARGE LOT MAP", FILED IN BOOK —... OF PARCEL MAD, A PACE LOT OR S.C.

SUBDIVISION MAP ACT SECTION 66477.5 CERTIFICATE

PUBSUANT TO SECTION 66477.5 OF THE SUBDIVISION ACT MAP ACT, THE CITY OF ELK CROYS CANALL RECONNEY LOTA ON THE MAD OF SUBDIVISION NO.15-029-03. BRUCEVILLE MEDONS-VILLAGE 5 TO THE SUBDIVIDES BELOW FT THE ABOVE MENTIONED ACREVIC MEMORY 5 TO THE SUBDIVIDES THE SAME PUBLIC PURPOSE FOR WHICH THE PROCERTY WAS DEDICATED DOES NOT EXIST, OR THE PROPERTY OR ANY PORTION THEREOF IS NOT NEEDS FOR PUBLIC UTILIES EXCEPT FOR MAY PORTION OF THE REOPERTY HAIT IS AMEN PORTION OF THE REOPERTY HAIT IS AMEN PUBLIC PURPOSE OF PUBLIC UTILIES EXCEPT FOR MAY PORTION OF THE REOPERTY HAIT IS AMEN PUBLIC PURPOSE OF PUBLIC UTILIES.

TAYLOR MORRISON OF CALIFORNIA LLC NAME OF SIGNING COMP SUDIVIDER:

ADDRESS:

81 BLUE RAVINE ROAD, SUITE 220 FOLSOM, CA 95630

BRUCEVILLE MEADOWS - VILLAGE 5 SUBDIVISION NO. 15-029-05

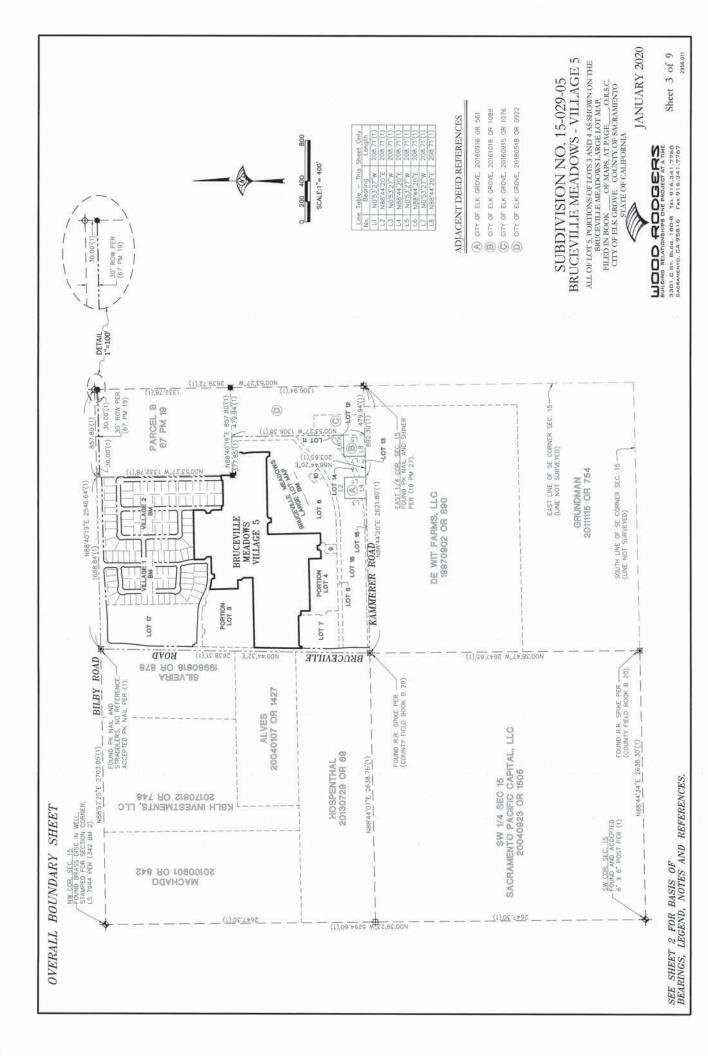
ALL OF LOT 5, PORTIONS OF LOTS 3 AND 4 AS SHOWN ON THE BRUCEVILLE MEADOWS LARGE LOT MAP, FILED IN BOOK OF MAPS, AT PAGE OR.S.C. CITY OF ELK GROVE COUNTY OF SACRAMENTO STATE OF CALJFORNIA

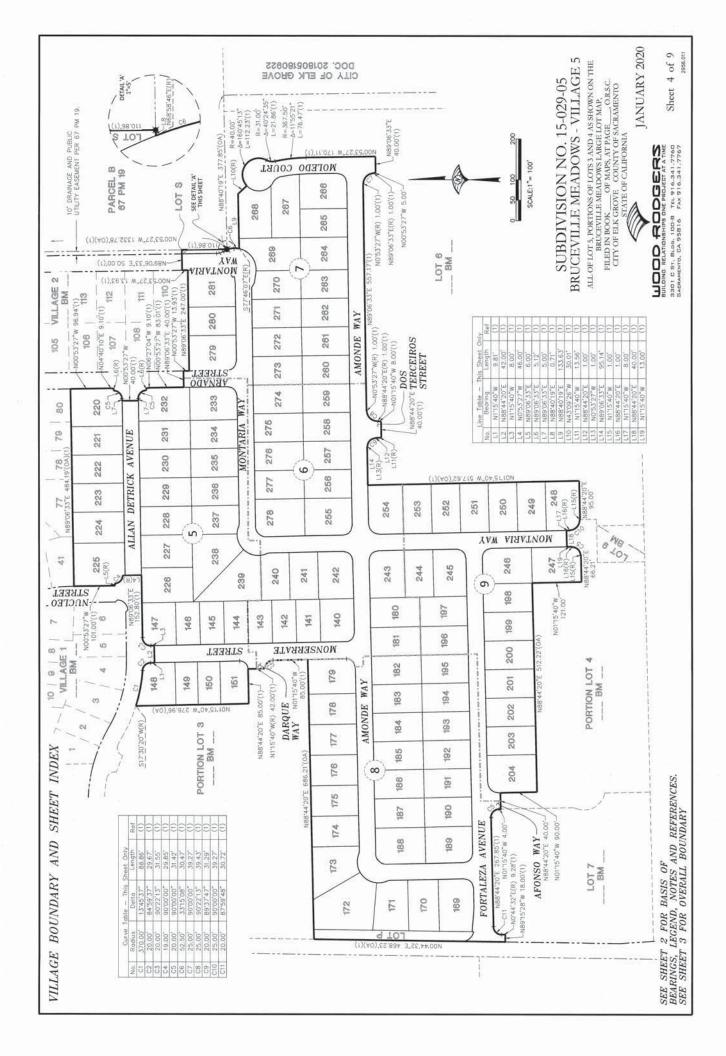


JANUARY 2020

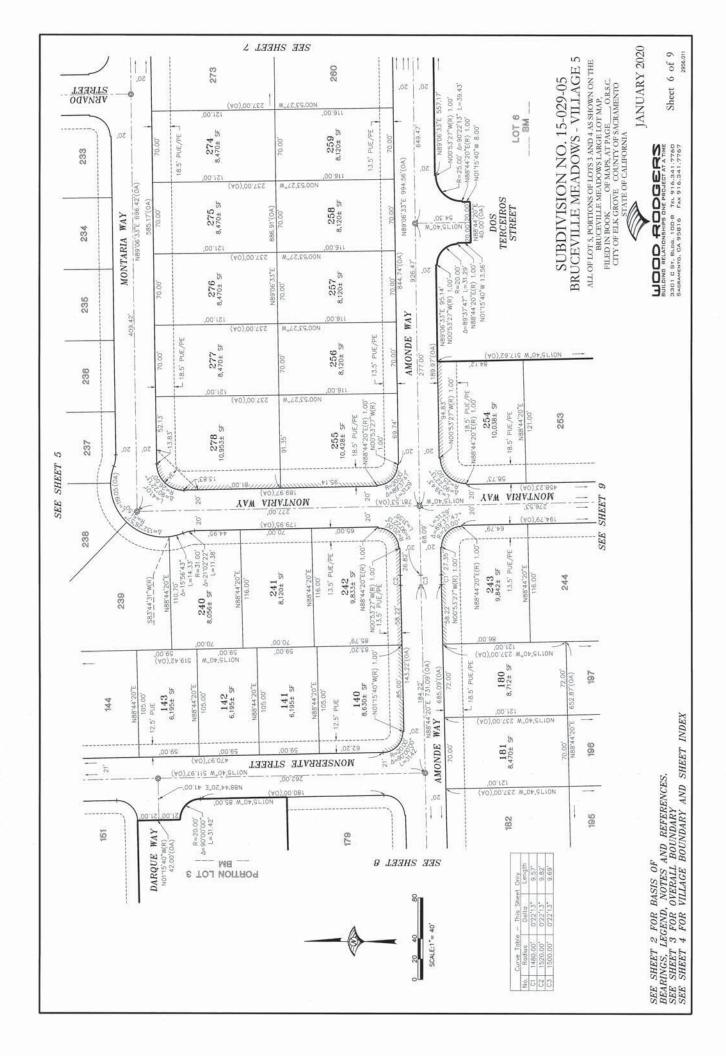
3301 C ST, BLOG. 100-B Tel 916.341.7760 SAGRAMENTO, CA 95816 FAX 916.341.7767

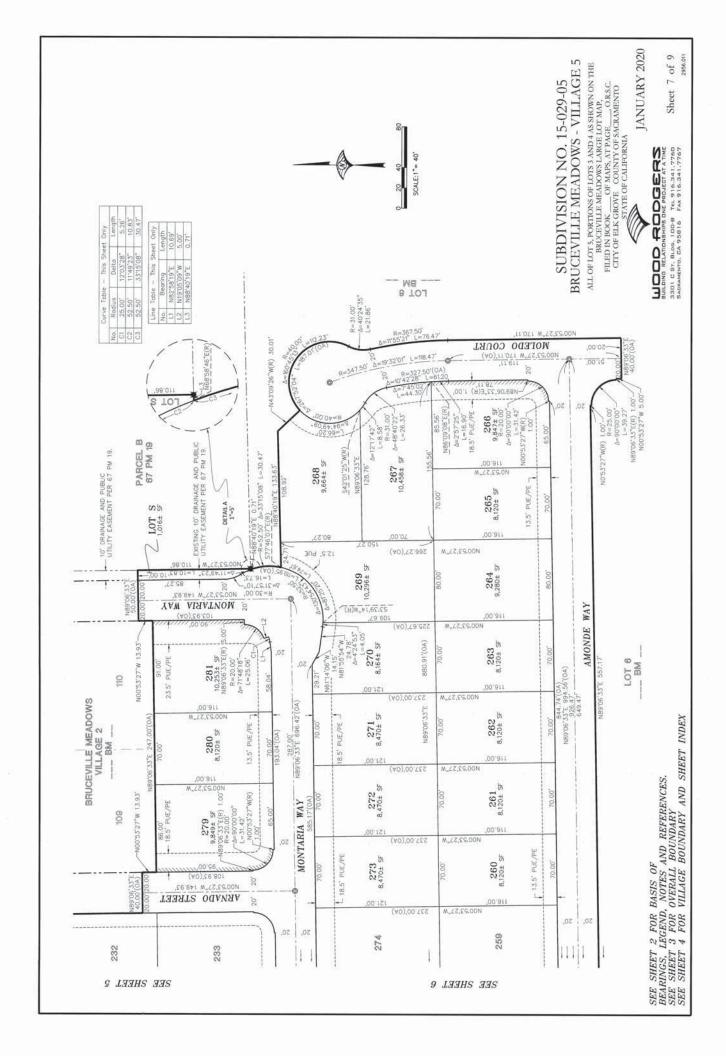
2 of 9 2956.011 Sheet

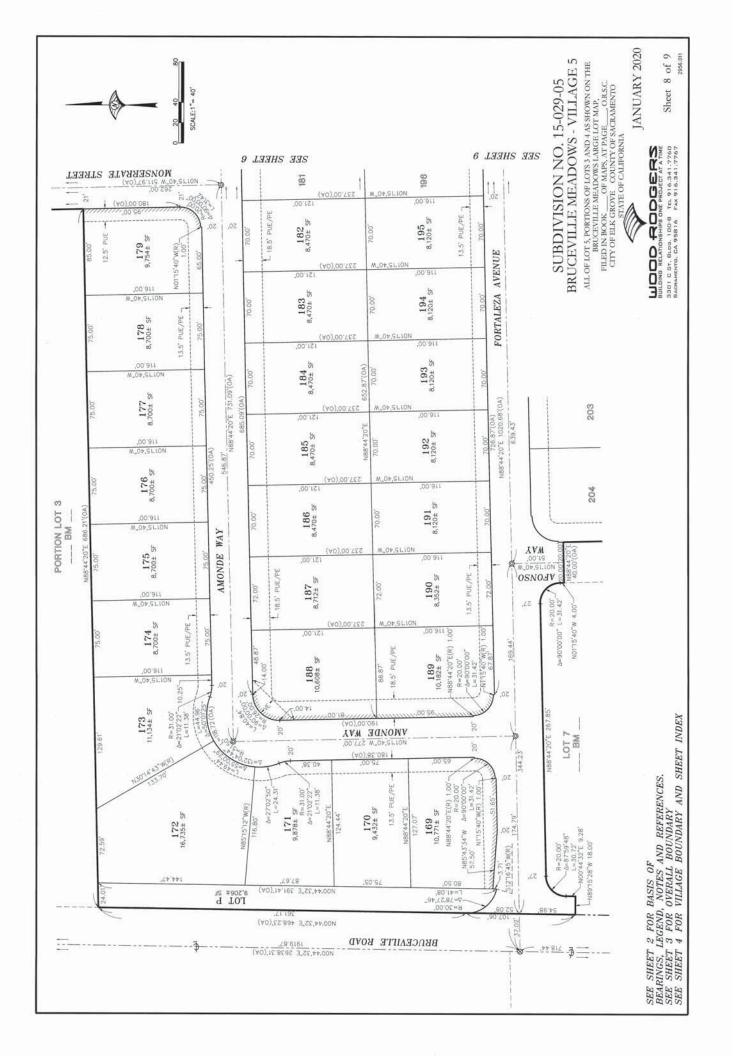




BOOK









CERTIFICATION ELK GROVE CITY COUNCIL RESOLUTION NO. 2020-069

STATE OF CALIFORNIA)	
COUNTY OF SACRAMENTO)	SS
CITY OF ELK GROVE)	

I, Jason Lindgren, City Clerk of the City of Elk Grove, California, do hereby certify that the foregoing resolution was duly introduced, approved, and adopted by the City Council of the City of Elk Grove at a regular meeting of said Council held on March 25, 2020 by the following vote:

AYES: COUNCILMEMBERS: Ly, Detrick, Hume, Nguyen, Suen

NOES: COUNCILMEMBERS: None

ABSTAIN: COUNCILMEMBERS: None

ABSENT: COUNCILMEMBERS: None

Jason Lindgren, City Clerk City of Elk Grove, California